# Boundary-layer phenomena in the vicinity of an isolated mountain

A climatography based on an operational high-resolution forecast system

#### Stefano Serafin<sup>1</sup>, Stephan F.J. de Wekker<sup>2</sup> and Jason C. Knievel<sup>3</sup>

<sup>1</sup> Department of Meteorology and Geophysics, University of Vienna, Vienna, Austria
<sup>2</sup> Department of Environmental Sciences, University of Virginia, Charlottesville, USA
<sup>3</sup> Research Applications Laboratory, National Center for Atmospheric Research, Boulder, USA









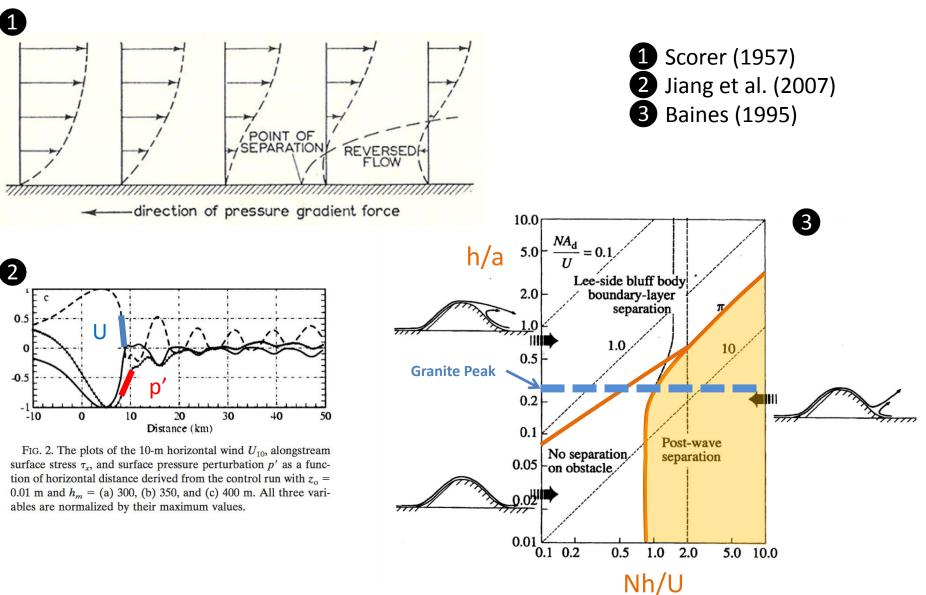


#### **Granite Peak**

• Granite Peak, Dugway Proving Ground, target area of the MATERHORN-X field campaigns.

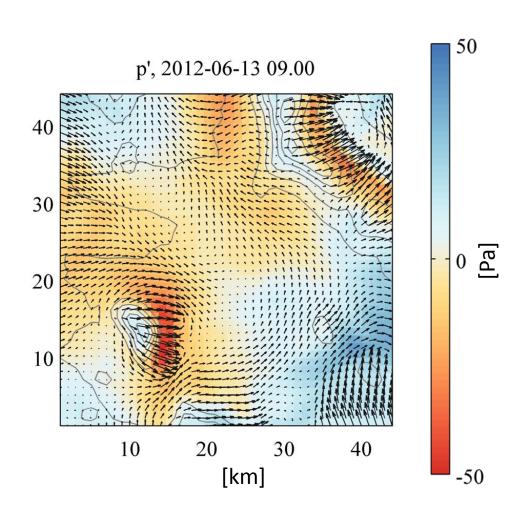


#### **Boundary-layer separation (BLS)**



#### 4DWX

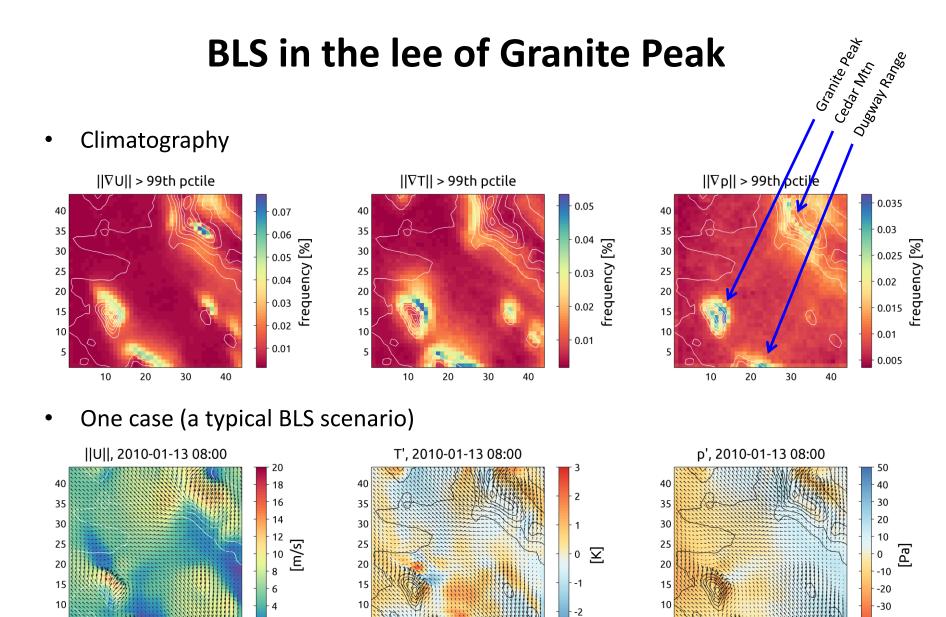
- Does BLS occur in the lee of Granite Peak? Can Granite Peak help us learn anything new about BLS?
- Look at NWP model output!
- Operational NWP in the area is provided since the 1990s by NCAR-RAL (4DWX, now 1.1-kmresolution WRF runs with observation nudging).



#### **Research question**

- What are the scenarios that can lead to BLS in the lee of Granite Peak?
- How to answer:
  - Use 4DWX output to produce a climatography of surface gradients\* of p, T, wind speed. Period: 2009-2012 (unchanged model settings, hourly output: ~35000 samples).
  - 2. Identify areas where the strongest gradients occur.
  - 3. Examine events where the strongest gradients were recorded.

\* *p* and *T* have clear altitudinal and seasonal dependencies. In both cases, this low-frequency variability has to be filtered. The resulting filtered fields are free of any altitudinal/seasonal fingerprint and only reflect mesoscale meteorological variability.

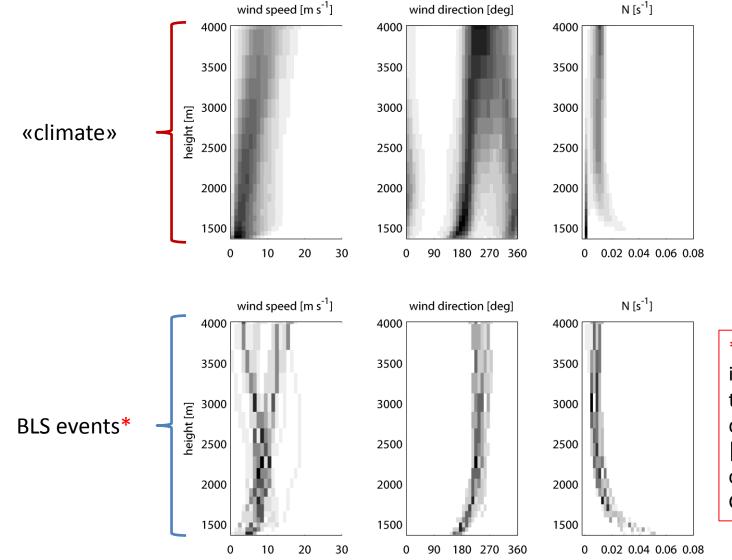


-3

-40

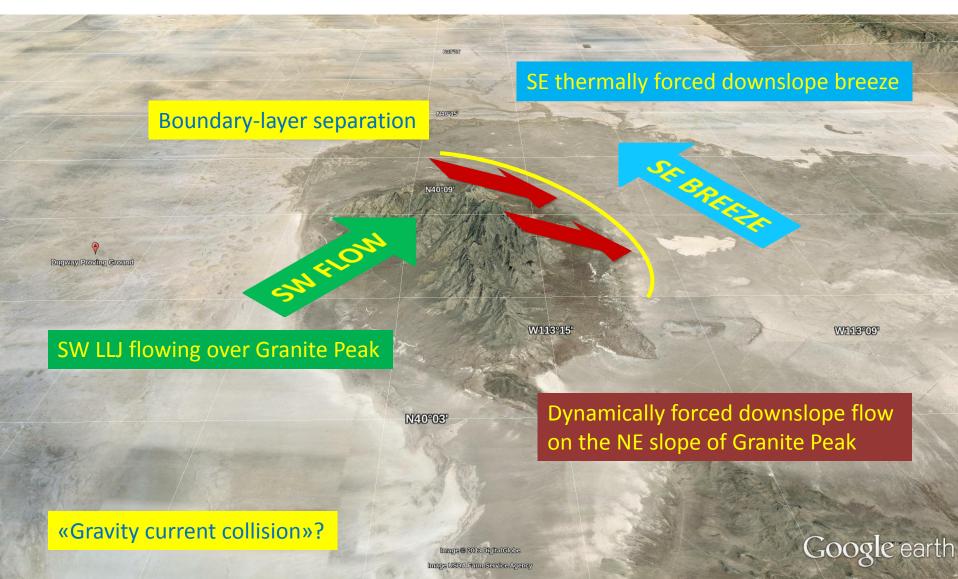
-50

### BLS scenario /1



\* Those where events included in the right tails of the frequency distributions of  $||\nabla U||$ ,  $||\nabla p'||$  and  $||\nabla T'||$  are co-located near Granite Peak.

#### BLS scenario /2



#### Summary

- 4DWX operational simulations suggest that BLS is a likely event in the lee of Granite Peak (esp. NE slope).
- Most BLS cases are considerably more complex than the simple «2D» picture.
  - Highly transient.
  - Upstream profile with a LLJ (?) and directional shear.
  - Partially blocked flow.
  - Surface cooling.
  - Non-uniform roughness.
- Next step: find evidence of this type of dynamics in the MATERHORN-X measurements.

## Thank you for your attention!

Info: new session

AS1.6/NP4.7, Atmospheric processes over complex terrain at the upcoming EGU General Assembly Vienna, Austria, 27 April – 02 May 2014 *Conveners*: Dino Zardi, Stefano Serafin and Ivana Stiperski

http://meetingorganizer.copernicus.org/EGU2014/session/14954

**Research supported by:** 

✓ FWF, Austrian Science Fund, grant P-24726 N27 (University of Vienna).

#### 4DWX

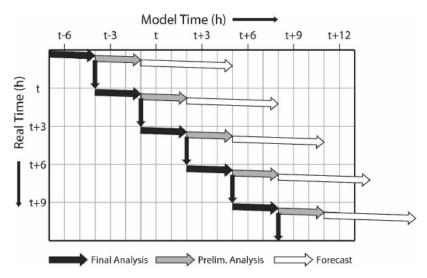
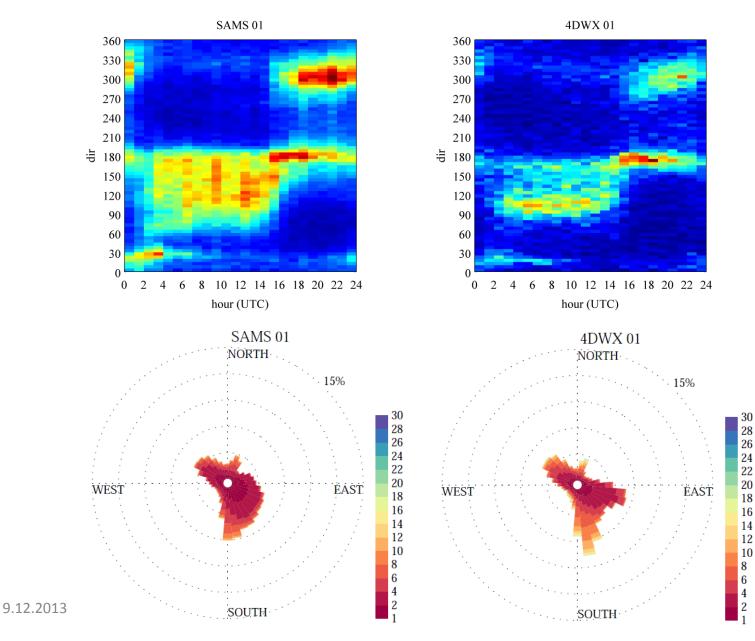


FIG. 3. The data assimilation and forecast cycle. The ordinate axis is wall clock time, and the abscissa is model time (i.e., the time being simulated during the data assimilation or forecast process). The slope of the arrows indicates the elapsed time associated with the model's execution, but the particular slope shown here is not meant to quantitatively indicate model efficiency. An example follows of the 0800 UTC cycle (real-time *t* on the ordinate = 0800). The cycle starts at 0820 UTC and generates a 3-h final analysis (horizontal black arrow) from 0400 to 0700 UTC in 20–30 min. Then the model writes a restart file (vertical black arrow) for the next cycle (1100 UTC, t + 3 on the ordinate) to start with. The model then continues to produce a preliminary analysis and a forecast for the current cycle, where the real time will be about 1110 UTC by the time the forecast (white arrow) terminates at t + 36 h.

#### The Operational Mesogamma-Scale Analysis and Forecast System of the U.S. Army Test and Evaluation Command. Part I: Overview of the Modeling System, the Forecast Products, and How the Products Are Used

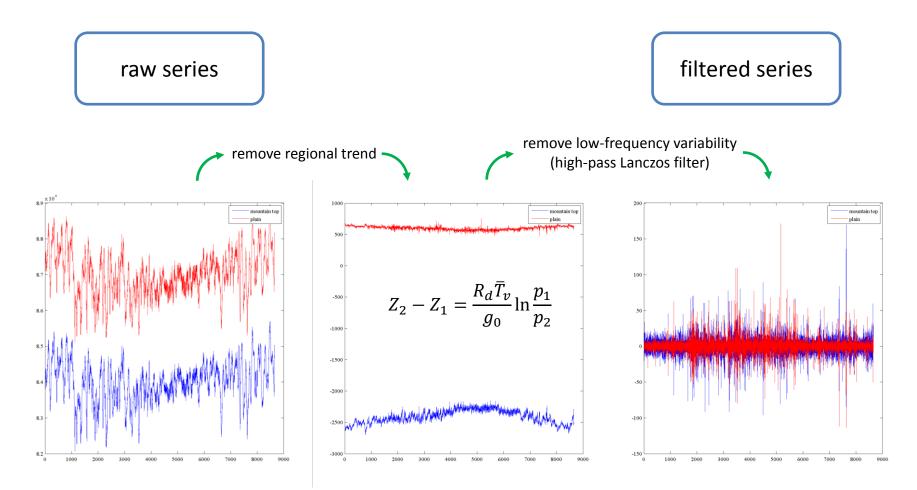
Yubao Liu,\* Thomas T. Warner,\*,+ James F. Bowers,<sup>#</sup> Laurie P. Carson,\* Fei Chen,\* Charles A. Clough,<sup>@</sup> Christopher A. Davis,\* Craig H. Egeland,<sup>&</sup> Scott F. Halvorson,<sup>#</sup> Terrence W. Huck Jr.,\*\* Leo Lachapelle,<sup>++</sup> Robert E. Malone,<sup>##</sup> Daran L. Rife,\* Rong-Shyang Sheu,\* Scott P. Swerdlin,\* and Dean S. Weingarten<sup>@</sup>

#### **4DWX vs. SAMS observations**



11

#### Filtering of *p* and *T* fields



atmospheric pressure, plain atmospheric pressure, Granite Peak

#### 2D vs. 3D obstacles

